

# **Tapping into Available Capacity in Existing Infrastructure** to Create Water Supply and Water Quality Solutions

White Paper

David Pedersen, General Manager John Zhao, Project Manager and Director of Facilities and Operations Las Virgenes Municipal Water District

Amanda Heise, Project Manager Jacobs

September 27, 2019







www.jacobs.com | worldwide

# **Supporting Agencies**



























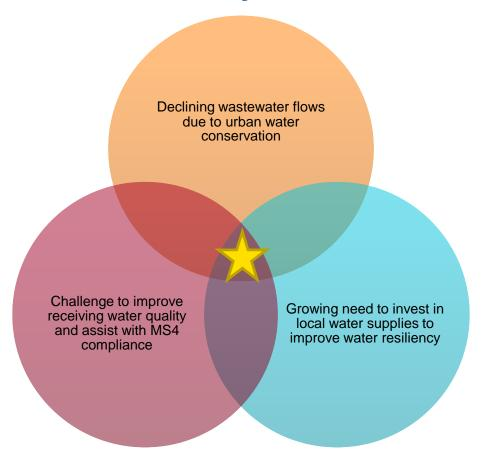


## **Agenda**

- 1. Primary Drivers
- 2. Project Goal
- 3. Phase 1 White Paper
  - Scope, Findings, Conclusions
- 4. Phase 2 White Paper
  - Current Efforts and Next Steps

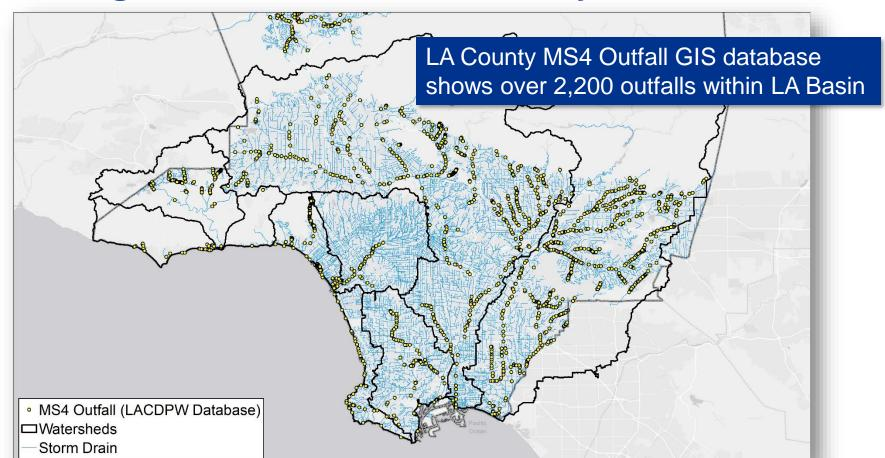


## **Primary Drivers for Study**

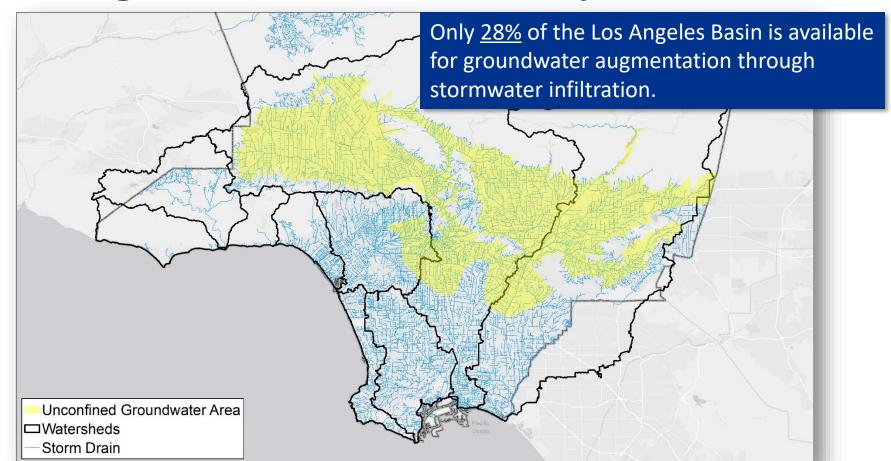




#### Los Angeles Basin Storm Drain System



#### Los Angeles Basin Storm Drain System



#### **Eliminating Dry Weather Flow**

















Capture and Reuse or Infiltrate

Treat and Discharge

**Divert to Sewer** 



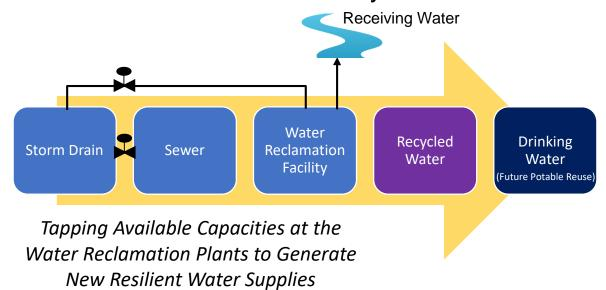






#### **Project Goal**

- Explore leveraging available capacity in the water reclamation plants (WRPs) for treating urban runoff to:
  - Improve receiving water quality
  - Generate new local source of recycled water





#### Vernacular

- Dry Weather Diversion (DWD): a diversion of nonstormwater flows from the storm drain system to the sanitary sewer system. Also referred to as low flow diversion (LFD)
- Wet Weather Diversion (WWD): a diversion of both non-stormwater and stormwater flows from the storm drain system into the sanitary sewer system. Note: diverted volume is location specific



#### Phase 1 White Paper: Scope of Work

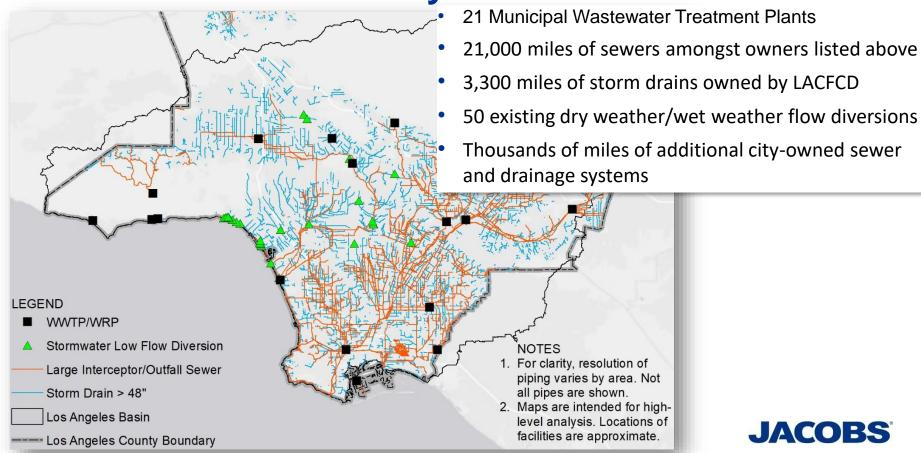
- Study Area: Los Angeles County
- Task 1: Data Collection and Review
  - Current studies specific to stormwater capture for water supply
  - Map WWTPs, sewer lines, storm drains, and existing LFDs
  - Inventory 21 municipal WWTPs and historic influent flows
  - Current federal, state, and local policies that prohibit or allow storm drain diversions to the sanitary sewer
- Task 2: Develop White Paper
  - Findings and considerations for utilizing existing wastewater and stormwater infrastructure for capture, reuse, and water quality improvements

#### **Current Studies**

Review alignment with existing local/regional planning documents:

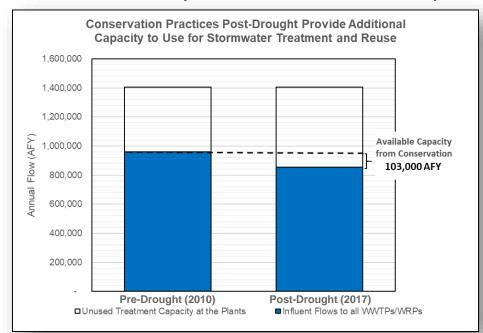



**Infrastructure Inventory** 



#### **Inventory of Annual Influent WWTP Flows**

- Conservation → 103,000 AFY Reduction of Influent WWTP Flows (2010 vs 2017)
- 1.4M AFY capacity amongst 21 WWTPs, only 61% of capacity utilized in 2017
- Future recycled water demand expected to more than double





#### **Phase 1 Completion**

- "Phase 1" Study Completed May 2018
  - Available on LVMWD website
- Conclusions
  - Opportunity to maximize use of existing infrastructure (inherently providing a more cost effective solution)
  - Diversions should be analyzed on a case-by-case basis to ensure permissive integration
  - Controlled diversions from the SD to SS can help to address MS4 requirements while helping to meet future demands
- Illustrated the need for additional study to:
  - Address potential challenges and complexities
  - Engage a much broader group of stakeholders

WHITE PAPER

PRE-RELEASE VERSION

Tapping into Available Capacity in Existing Infrastructure to Create Water Supply and Water Quality Solutions

Prepared for
Las Virgenes Municipal Water District
Main San Gabriel Basin Watermaster

May 2018

#### ch2m:

CH2M HILL Engineers, is 1000 Wilshire Suite 2100 Los Angeles, CA 90017



#### **Phase 2 White Paper**

- Phase 2 Initiated March 2019
  - Purpose: build upon work in Phase 1
- Partnership of 13 agencies
- Metropolitan Water District Future Supply Actions Funding Program
  - FSA application submitted August 31, 2018
  - Awarded \$339,500 by MWD Board January 8, 2019















Municipal Water District











This Agreement is made and entered into by and between the following the analysis of "Outer," and authorising as "Do agencies pereinater referred to individually as 'Party' and between the following public encounters and find a study explained consoliuration to be into available to encounters. agencies (herenater reterred to individually as "Parly" and collectively as "Parlies") to cooperatively, prepare and fund a study evaluating opportunities to be into available canasiva section infrastructure to remake water sureals and water oranic evaluations.

\*\*CASANCT: Cay of to Bangeles, Department of Water and Power (hereinafter referred to as a support of the suppo

City of Torrance (hereinafter referred to as "Torrance");
 County Sanitation District No. 2 of Los Angeles County (hereinafter referred to as "Access").

LACSOT:

Las Vigenes Municipal Water District (hereinafter referred to as "LVMWO"

Annual County Product Assessment for referred to as "LVMWO" Las vigenes Municipas Water Listinct (nerenamer retered to as LVMVV).

Los Afgeles County Flood Control Destrict (hereinafter retered to as TAGFCD). Sasin 7.
Three Valleys Municipal Water District (hereinafter referred to "Three Valleys").

Innee valleys Municipal Water District (hereinafter reterred to "Three Valleys"):
 Uppus San Gabrief Valley Municipal Water District (hereinafter referred to as
 Innee Plietner"): and

WHEREAS, the Paries consist of public agencies with responsibility for various aspects of vater resources management in the County of Los Angeles including flater contact usater resources management in the County of Los Angeles, including flater contact usater resources and county of Los Angeles, including flater uniform vater resources or resources and resources are resources or resources. aspects of valer resources management in the County of Los Angeles, including food control, water conservation, surface water quality, stormwater management, groundwater and wastewater collection, feestment and recursion.

WHENCAS, in May 2016, LVWMO, Main San Gaornel Usain and WiviL comprehens
a Phase I White Paper on Tapping into Available Capacity in Existing infrastructure to
Crossia Water Survals and Water Crustics Solutions that hierbildhed the colorial movils of a Phase 1 White Paper on Tapping into Available Capacity in Existing Infrastructure to Create Water Supply and Water Quality Solutions that highlighted the Potential meters of the Commission o Create Water Supply and Water (Water) Solutions that regingated me potential meres or controlled and strategic integration of the region's existing atomisates and wasterwards and water and solutions and solutions are supply and according to the solutions and solutions are solved for the solutions and solutions are solved for the solu ontrolled and strategic integration of the region's existing stormwater and was a strategic integration of the region's existing stormwater and was a strategic integration of the region's existing stormwater and was a strategic integration of the region's existing stormwater and was a strategic integration of the region's existing stormwater and was a strategic integration of the region's existing stormwater and was a strategic integration of the region's existing stormwater and was a strategic integration of the region's existing stormwater and was a strategic integration of the region's existing stormwater and was a strategic integration of the region's existing stormwater and was a strategic integration of the region's existing stormwater and was a strategic integration of the region's existing stormwater and was a strategic integration of the region's existing stormwater and was a strategic integration of the region's existing stormwater and was a strategic integration of the region's existing stormwater and was a strategic integration of the region's existing stormwater and was a strategic integration of the region's existing stormwater and was a strategic integration of the region's existing stormwater and was a strategic integration of the region's existing stormwater and was a strategic integration of the region's existing stormwater and was a strategic integration of the region of the systems to acmeve muniple beneats, namely eminancing me quanty or recording solutions and increasing water supplies available for recycling.

City of Pasadena (hereinafter referred to as "Pasadena"): City of Tottance (hereinafter referred to as "Tottance");

cooperatively prepare and fund a study evaluating opportunities to tap into availability in existing infrastructure to create water supply and water quality solutions: Central Basin Municipal Water District (hereinafter referred to as "Central Basin"). Central Basin Municipal Water District (hereinafter referred to as "Central Basin");
 City of Los Angeles, LA Sanitation and Environment (hereinafter referred to as "Assaur.")



Phase 2 White Paper: Tapping into Available Capacity in Existing Infrastructure to Create Water

Supply and Water Quality Solutions Proposal for Future Supply Actions Funding Program August 31, 2018











#### Phase 2 White Paper: Scope of Work

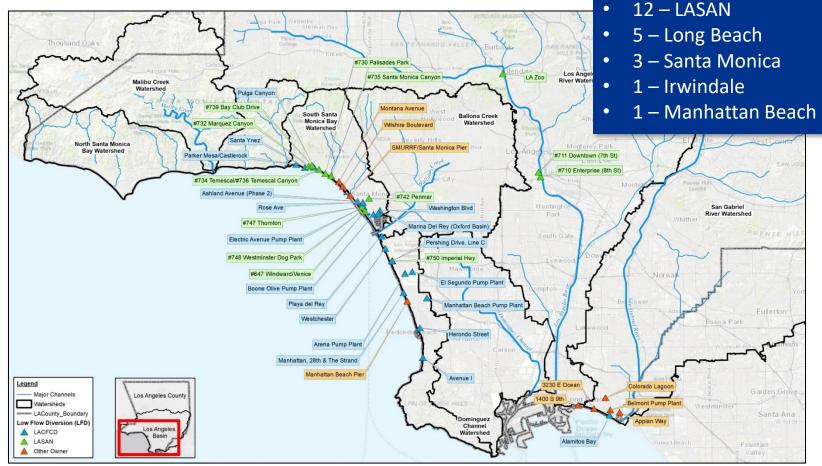
- Data Collection and Review
- Identification of DWDs for Case Studies



- Case Studies and Operator Interviews
- Conceptual Plan to Divert Remaining Dry Weather Flows
- Storage Considerations
- Outreach to Regulators
- Framework for Implementation of DWDs and WWDs
- Conclusions, Recommendations, and Report (Feb/Mar 2020)



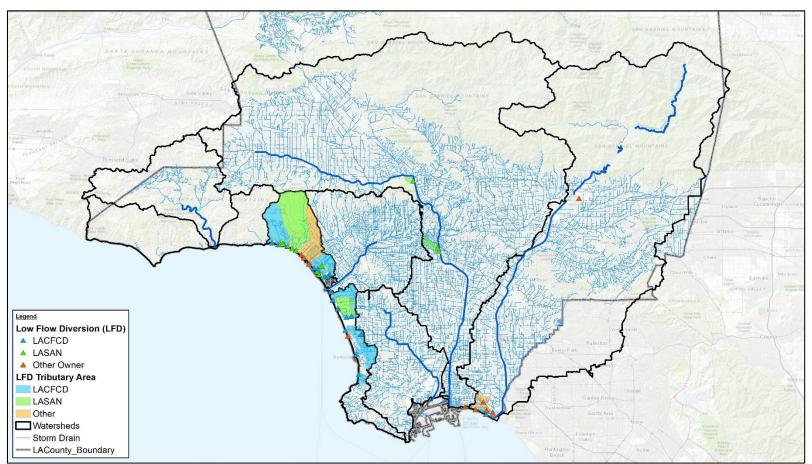
#### **DWD/WWD Inventory**



41 Existing Diversions:

19 – LACFCD

# **Tributary Mapping**



#### Flow Analysis Findings

- Existing DWDs are effective in preventing dry weather discharges
- Average DWD flows are much less than design capacity (designed to capture peak flows)
- Opportunity to optimize and capture wet weather flow
- Average influent flows to Hyperion and JWPCP indicate potentially available capacity

## **Next Steps**

- Phase 2 White Paper
  - Quantification of Dry Weather Flows
  - Assess WWDs
  - Roadmap for Agencies to Follow
  - Recommendations
- Future Considerations
  - Implementation of Recommendations
  - Collaboration and Planning

#### **Thank You!**

